

of Contents:	
Plan:	S-1
nal Plans:	A-1
rd Detail:	A-2
ation Photo:	A-3
rical Plan:	A-4

Description of Project:

Intersection of Ocean Ave. and San Carlos St., Carmel-by-the-Sea

Proposed Work:

1. Install (6) 3" diameter ungalvanized steel pipe bollards as per location on the site plan. 10' traffic lane width to be maintained.

2.Install chain barrier on the east side.

3. Bollards and chain barrier to be ungalvanized metal so as to rust and match the existing railing on the west side of the monument.

4.Install four LED flood lights as per electrical plan, page 5.

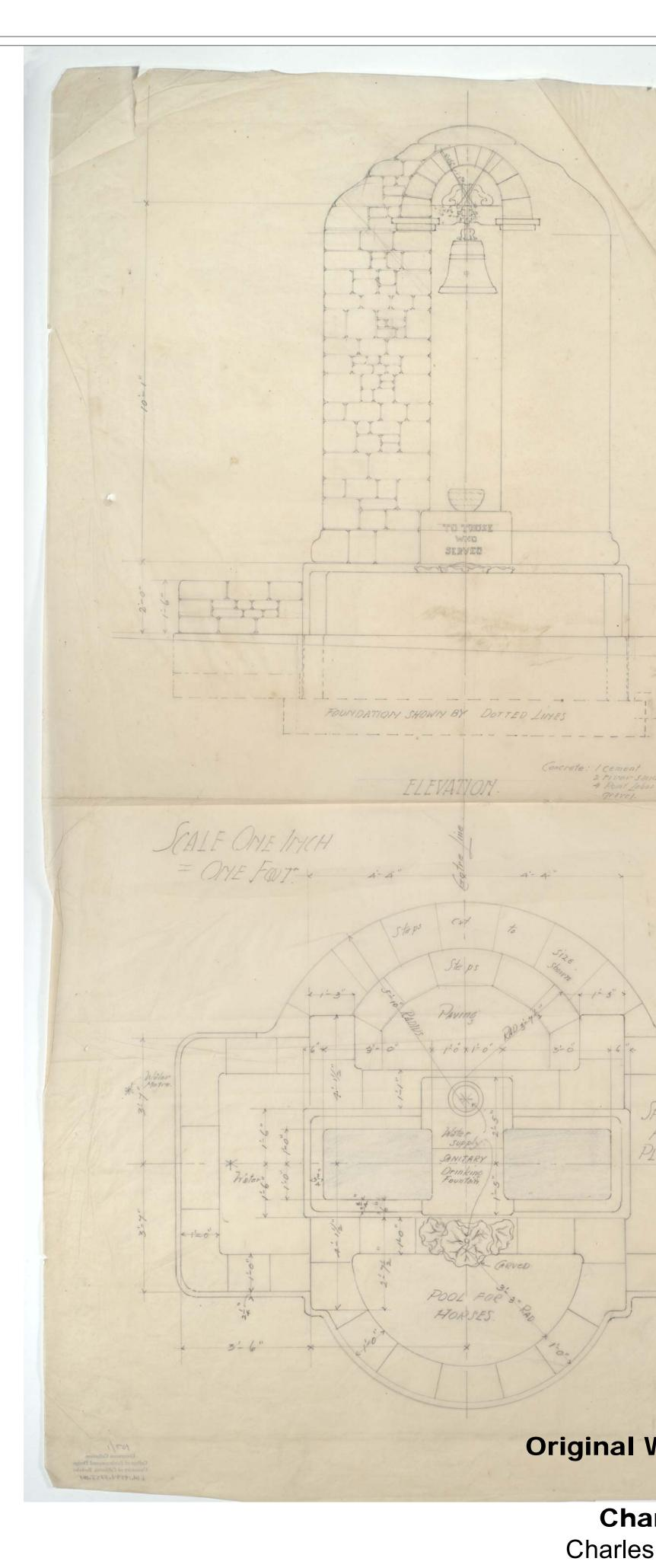
Construction Methods:

1. Use mechanical auger to drill 4" holes for pipe bollards.

2. Set bollards in concrete.

3. Patch asphalt at bollards.

		<u>NO</u>	TES:			
NO.		VISIO		BY	DATE	
1	HRE	3 Recomme	ndations	M. LePage	2/1/21	
or builder's will be done contractor s	specification at the own hall verify a	ons and any o ner's and / or all dimension	hanges made builder's expe s and enclose	wn to comply wit on them after p ense and response d drawing. LeP astruction has be	rints are made sibility. The age	
every effort maker can r check all dir responsible these plans	has been r not guarant nensions a thereafter. prior and c	nade in the p ee against h nd other det The design during constru	preparation of uman error. T ails prior to co er shall be not uction of the p	this plan to avoid he contractor of f nstruction and b ified of any chan	i mistakes, the the job must e solely ges made to	
	ole withou	t the written o	consent of the			
				Greene		
•	¥ 		l of	St.		
	NO		tion	SO		
	air		sect	arl	T I	
	Sep	L	intersection of	San Carlos St	ů	
	reservation ar	ial	side of the	Ocean Ave. and	he	
•	<u>atio</u>	mor	e of	ve.	oy-t	
	<u>srva</u>	WWI Memorial	side	N A	Carmel-by-the	
	ese		East	ceal		
	ק	Š	Ц	ŏ	Ű	
<u></u>	VNE	100 7		Γ INFO:		
	_	_	_	_		
	hael	LePag		<u>.</u> -		
	(831) 595-1374 mlepage@lepageconstruction.com					
	DRAWING: Site Plan					
	Site Plan					
			<u>CALE:</u> "=1'-0"			
	<u>DATE:</u>					
	5-20-20					
	PAGE: S-1					



MEMORIAL FOUNTAIN + TO THOSE WHO SERVED IN THE LATE WAR TO BE PRESENTED TO "CARMEL BY THE SEA" BY THE COMMUNITY CLUB AMD OTHERS C. SUMMER, GREENE ARCHITECT CARMEL

the top

Original WWI Memorial Arch Plans

by

Concrete: 1 Cement 2 Hiver Sand 4 Point Lebos

3-0

*6

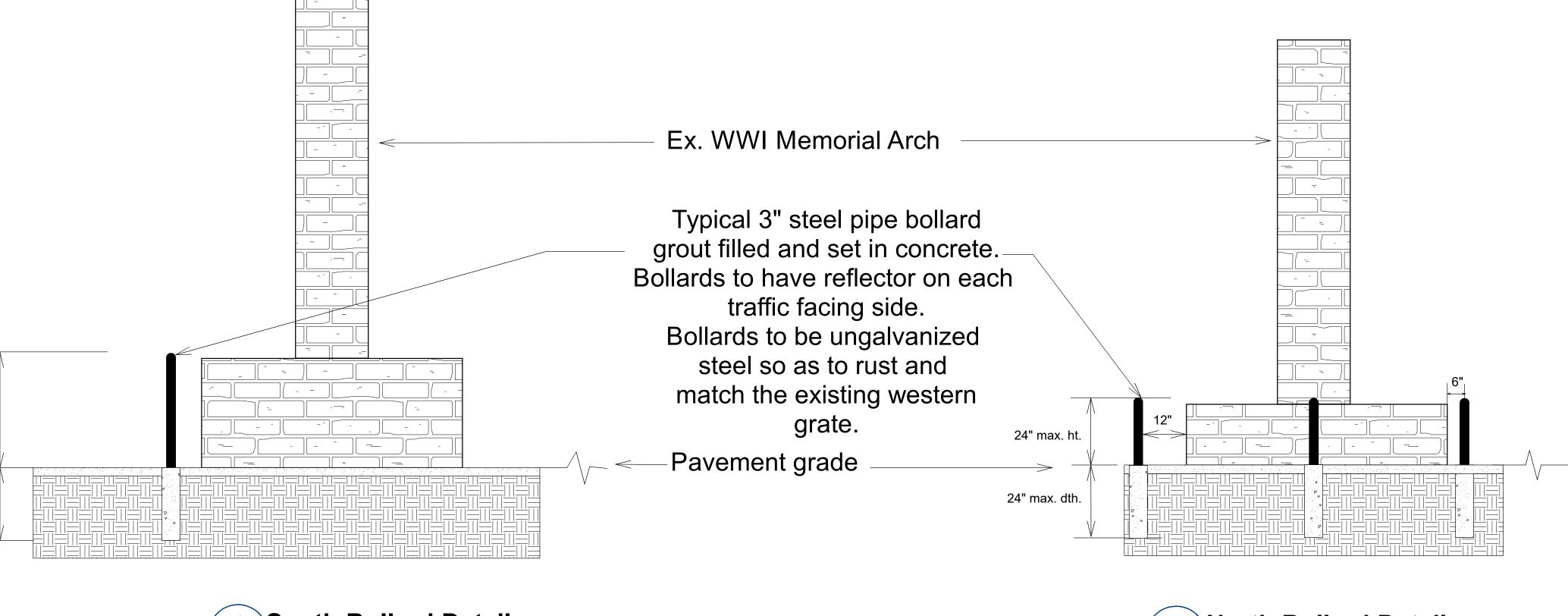
PACE FOR

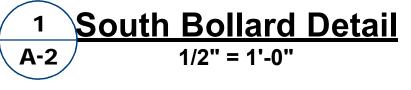
LAMTING

Water

Charles Sumner Greene Charles Sumner Greene Collection Environmental Design Archive College of Environmental Design University of California, Berkeley


		<u>NO</u>	TES:		
NO.	RE		NS:	BY	DATE
<u>NO.</u>					
T- 4					
or builder will be do contractor Construct every effor maker can check all	's specificat ne at the ow r shall verify ion, Inc. is r ort has been n not guarar dimensions	ions and any o rner's and / or all dimension not liable for er made in the p ntee against h and other det	changes made builder's expe- s and enclose rrors once cor preparation of uman error. T ails prior to co	e on them after ense and respo ed drawing. Le struction has b this plan to avo he contractor o onstruction and	Page begun. While bid mistakes, the f the job must be solely
these plan All drawin	ns prior and gs are the p whole witho	during constr property of the ut the written	uction of the p designer and consent of the	they are not to designer.	be reproduced
				<u>ESIGNI</u> Green	
	••		of	. :	
	Nork		ion c	os St	
	air V		sect	Carlo	ŋ
	d Repair Work:	Arch	intersection of	San Carlos St	ea, Ca
			thei		S
	atior	mori	e of	We.	by-th
	Preservation an	WWI Memorial	East side of the	Ocean Ave. and	Carmel-by-the-
	Pres	MM	Eas	Oce	Carl
0	WNE	R COI	NTAC	T INFC) <u>.</u>
			VN BY	<u>.</u>	
(83	81) 59	LePaœ 5-1374 e@lepa	4	nstructio	on.com
	C		<u>wing</u> nal F	<u>.</u> Plans	
		<u>S(</u>	CALE:		
			I/A		
5-20-20 <u>PAGE:</u>					
A-1					






2 North Bollard Detail A-2 1/2" = 1'-0"

	NOTES:			
NO. REVISIONS: BY	DATE			
To the best of my knowledge these plans are drawn to comply				
or builder's specifications and any changes made on them afte will be done at the owner's and / or builder's expense and resp contractor shall verify all dimensions and enclosed drawing. L Construction, Inc. is not liable for errors once construction has every effort has been made in the preparation of this plan to av	onsibility. The Page begun. While			
maker can not guarantee against human error. The contractor check all dimensions and other details prior to construction and responsible thereafter. The designer shall be notified of any ch these plans prior and during construction of the project. All drawings are the property of the designer and they are not f	d be solely nanges made to			
in part or whole without the written consent of the designer.				
PROJECT DESIGN				
Charles Sumner Green	е			
it of <u>k</u> :				
on s S				
se Cal	a			
an cert	U V			
<u>nd Repair Work:</u> Arch e intersection of d San Carlos St. Sea, Ca				
Preservation a WWI Memorial East side of th Ocean Ave. and	Carmel-by-the			
Ave	by.			
reservation WI Memoria ast side of t cean Ave. a	el-			
eal	1			
Pres WWI East Ocea	Ca			
OWNER CONTACT INFO	<u>):</u>			
DRAWN BY:				
	Michael LePage (831) 595-1374			
Michael LePage (831) 595-1374				
Michael LePage	on.com			
Michael LePage (831) 595-1374 mlepage@lepageconstructi <u>DRAWING:</u>	on.com			
Michael LePage (831) 595-1374 mlepage@lepageconstructi	on.com			
Michael LePage (831) 595-1374 mlepage@lepageconstructi <u>DRAWING:</u>	on.com			
Michael LePage (831) 595-1374 mlepage@lepageconstructi <u>DRAWING:</u> Details	on.com			
Michael LePage (831) 595-1374 mlepage@lepageconstructi DRAWING: Details	on.com			
Michael LePage (831) 595-1374 mlepage@lepageconstruction DRAWING: Details <u>SCALE:</u> 1/2"=1'-0"	on.com			
Michael LePage (831) 595-1374 mlepage@lepageconstruction DRAWING: Details SCALE: 1/2"=1'-0" DATE:	on.com			



Typical damage caused by auto collisions into the base of the Monument South Elevation with Proposed **Bollards** and Chain Barrier

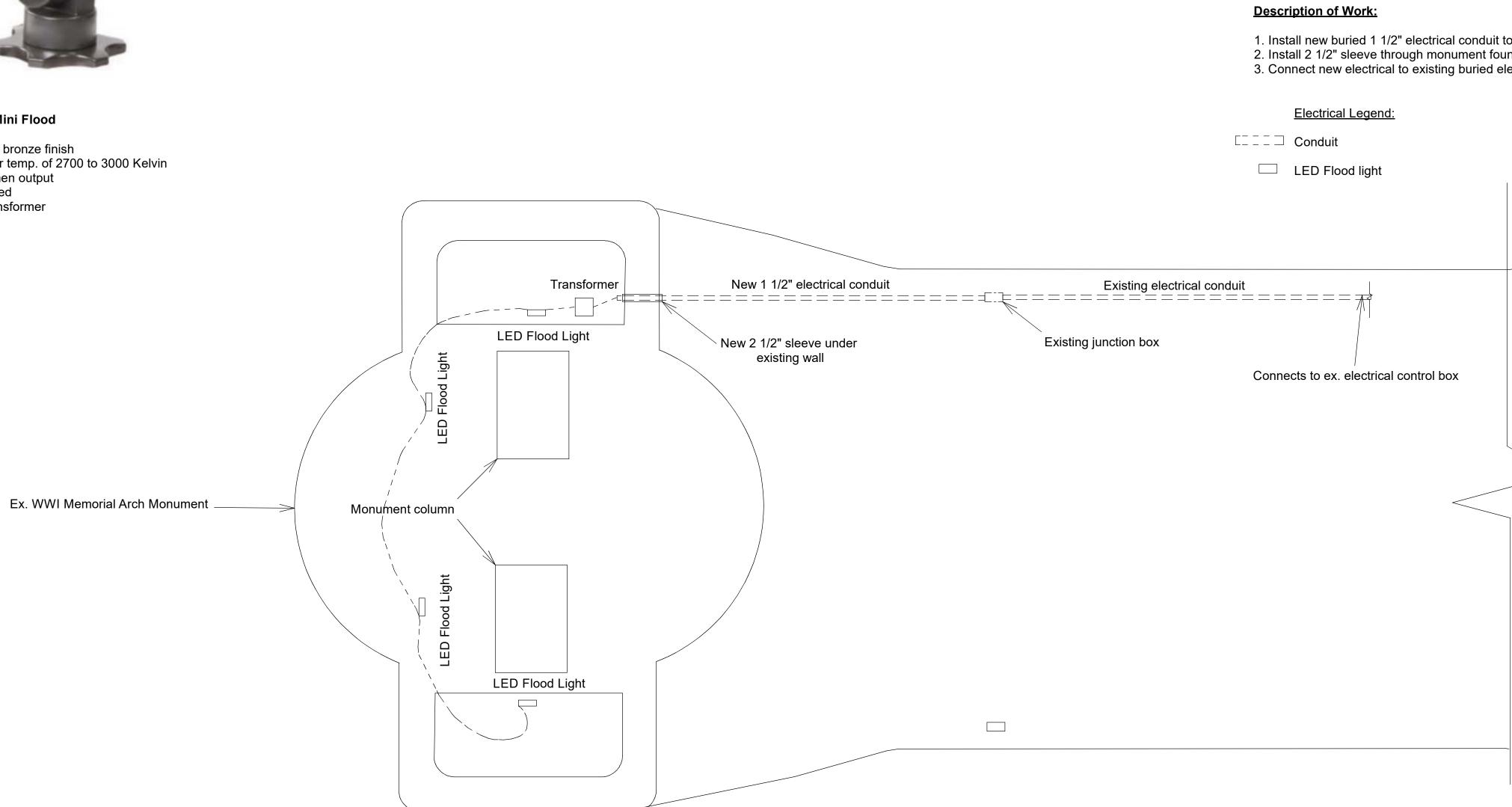


North Elevation with Proposed Bollards

		NC	TES:		
NO.	RE	VISIO	NS:	BY	DATE
					vith owner's and/
contractor s Construction every effort	hall verify n, Inc. is no has been	all dimension ot liable for e made in the p	is and enclose rrors once cor preparation of	ense and respo ed drawing. Le istruction has t this plan to avo he contractor o	Page begun. While bid mistakes, the
responsible these plans All drawings	thereafter prior and are the pr	. The design during constr roperty of the	er shall be no uction of the p	project. they are not to	be solely anges made to be reproduced
	P	ROJE	CT DE	ESIGN	ER:
	Chai	rles Sı	umner	Green	е
	••1		f	•	
•	nd Repair Work:		e intersection of	d San Carlos St.	
	N N		tio	OS	
•	air		e C	arl	æ
	ep	C	ers		Ü
	א	Arch	int	Sa	Sea, Ca
	an		he	and	
	L O	oria	of t		-th
	<u>/ati</u>	B	side of th	Ave	-by
	erv	Š			hel
	reservation	WWI Memoria	ast	Ocean Ave.	Carmel-by-the
ĺ	ם	3	Ш	0	C
<u>OV</u>	VNEI	R COI	NTAC	T INFC) <u>:</u>
			<u>VN BY</u>	<u>.</u>	
(831	hael I) 59	LePag 5-1374	ge 4		on.com
(831	hael I) 59	LePa 5-137 @lepa	ge 4	nstructio	on.com
(831	hael I) 59	LePa 5-137 @lepa 	ge 4 agecor	nstructio	on.com
(831	hael I) 59	LePa 5-137 @lepa <u>DRA</u> Ph	ge 4 agecor <u>WING</u> OtO	nstructio	on.com
(831	hael I) 59	LePa 5-137 @lepa <u>DRA</u> Ph	ge 4 agecor <u>WING</u> OtO	nstructio	on.com
(831	hael I) 59	LePa 5-1374 @lepa <u>DRA</u> Ph <u>S(</u>	ge 4 agecor <u>WING</u> OtO CALE: 'A	nstructio	on.com
(831	hael I) 59	LePa 5-1374 @lepa <u>DRA</u> Ph <u>S(</u>	ge 4 agecor <u>WING</u> OtO OtO CALE: 'A	nstructio	on.com
(831	hael I) 59	LePag 5-1374 @lepa DRA Ph <u>S(</u> N/ 5-20	ge 4 agecor <u>WING</u> OtO OtO CALE: 'A		on.com



WAC 5121 Mini Flood <u>Features:</u> Matt black or bronze finish Variable color temp. of 2700 to 3000 Kelvin Variable Lumen output Stake mounted Requires transformer



Electrical Plan

	<u>NOTES:</u>
	NO. REVISIONS: BY DATE
	To the best of my knowledge these plans are drawn to comply with owner's and/ or builder's specifications and any changes made on them after prints are made will be done at the owner's and / or builder's expense and responsibility. The contractor shall verify all dimensions and enclosed drawing. LePage Construction, Inc. is not liable for errors once construction has begun. While every effort has been made in the preparation of this plan to avoid mistakes, the maker can not guarantee against human error. The contractor of the job must check all dimensions and other details prior to construction and be solely responsible thereafter. The designer shall be notified of any changes made to these plans prior and during construction of the project. All drawings are the property of the designer and they are not to be reproduced in part or whole without the written consent of the designer.
l conduit to (4) new WAC 5121 LED Flood lights. ument foundation and below the first stone course of the monument f g buried electrical junction box. Provide new transformer.	PROJECT DESIGNER: Charles Sumner Greene
	<u>Work:</u> tion of os St.
xc	epair carl Ca
	al A and and ie-S
	Preservation ar WWI Memorial East side of the Ocean Ave. and Carmel-by-the.
	OWNER CONTACT INFO:
	DRAWN BY: Michael LePage (831) 595-1374 mlepage@lepageconstruction.com
	DRAWING: Electrical Plan
	<u>SCALE:</u> 1/2"=1'-0"
	<u>DATE:</u> 5-20-20 <u>PAGE:</u>
	A-4